

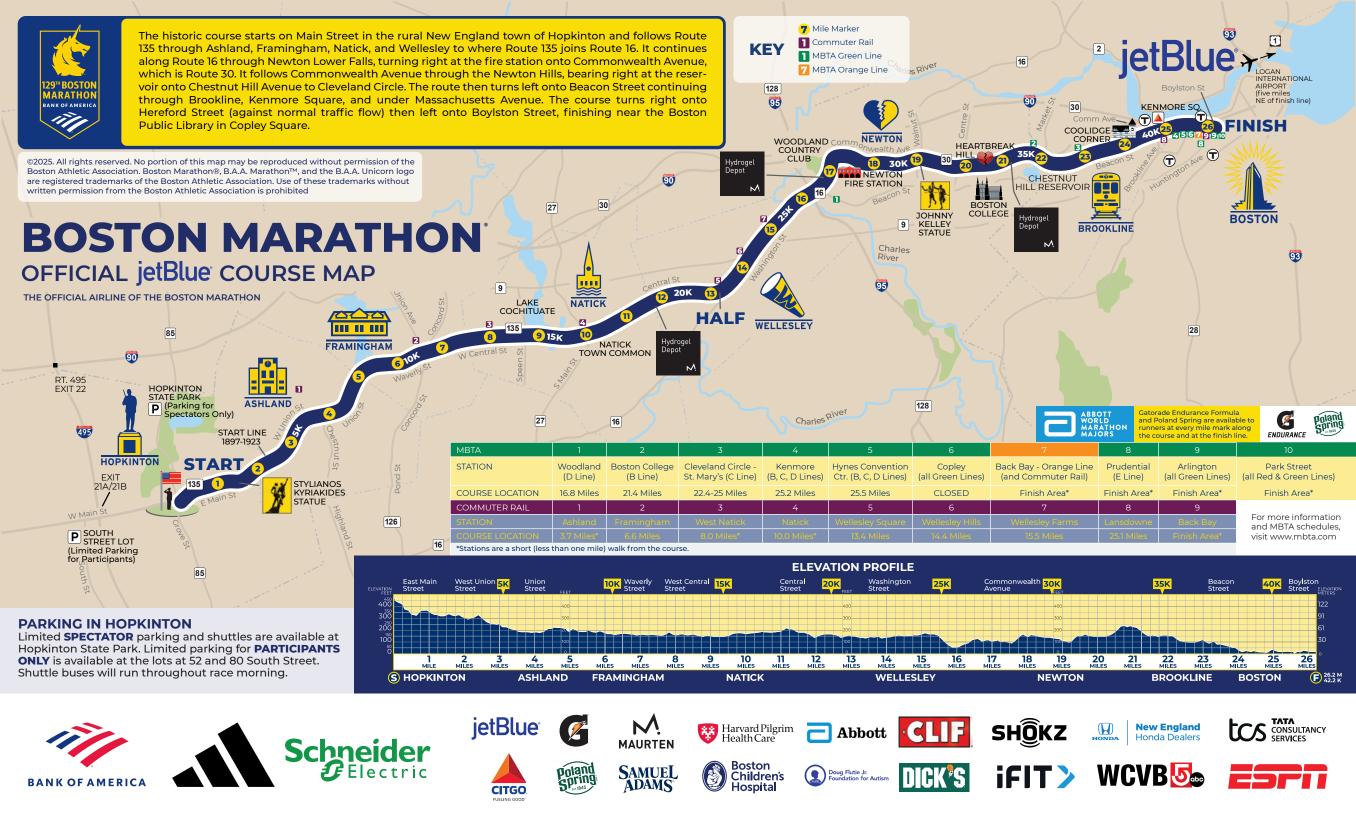
# Let's go farther together.

Proud to be the Official Airline of the Boston Marathon<sup>®</sup>, presented by Bank of America. And proud to expand our footprint in Boston, with the most flights to Florida and the Caribbean, plus new service to Madrid taking off this May.



**COURSE MAP** & SPECTATOR GUIDE





## HOPKINTON

**ROAD CLOSURES** 

Approximately 7:00 a.m. to 1:30 p.m.

#### **TIMELINE TO START**

Wheelchair Men	9:06 a.m.
Wheelchair Women	9:09 a.m.
Pro Men	9:37 a.m.
Pro Women	9:47 a.m.
Para Athletics Division	9:50 a.m.
Wave 1	10:00 a.m.
Wave	10:25 a.m.
Wave 3	10:50 a.m.
Wave 4	11:15 a.m.

#### **BEST PLACE TO WATCH**

Arrive early to the start line on Main Street and see 30.000 participants depart historic Hopkinton! The town of Hopkinton has been home to the start line since 1924.

#### **MOBILE APP TRACKING: START**

### ASHLAND

1.90 Mi ----- 4.95 Mi

#### **ROAD CLOSURES**

Pro Men

Approximately 6:15 a.m. to 1:20 p.m.

#### **TIMELINE THROUGH TOWN CENTER (3.1Mi)**

Wheelchair Men 9:15 a.m. Wheelchair Women 9:19 a.m. 9:52 a.m. Pro Women 10:04 a.m.



#### **BEST PLACE TO WATCH**

If you time it right, see your favorite runners pass by on Main Street then hop on the Commuter Rail to head down the course. The Ashland station is just under a mile from the course; be sure to check the train schedule on race day for precise timing.

#### **MOBILE APP TRACKING: 5K**

### FRAMINGHAM

4.95 Mi ----- 7.52 Mi

### **ROAD CLOSURES**

Approximately 7:00 a.m. to 1:55 p.m.

#### **TIMELINE THROUGH TRAIN DEPOT (6.6Mi)** Wheelchair Men 9:25 a.m.

Wheelchair Women Pro Men Pro Women

9:31 a.m. 10:07 a.m. 10:22 a.m.

MBTA FRAMINGHAM, WAVERLY STREET

#### **BEST PLACE TO WATCH**

The Framingham Train Depot is a great spot to watch the athletes pass by then jump on the inbound Commuter Rail to Boston. Check train schedules on race day for precise timing.

#### **MOBILE APP TRACKING: 10K**



22.45 Mi ----- 24.70 Mi

**ROAD CLOSURES** Approximately 8:00 a.m. to 4:45 p.m.

#### TIMELINE THROUGH COOLIDGE CORNER



#### **BEST PLACE TO WATCH**

The Beacon Street stretch of the course provides nearly three miles of vantage points and plenty of places to grab a snack before heading downtown for the finish on Boylston.

#### MOBILE APP TRACKING AVAILABLE

### NATICK

7.52 Mi · · · · · · · · 11.72 Mi

**ROAD CLOSURES** Approximately 7:30 a.m. to 2:45 p.m.

#### **TIMELINE THROUGH TOWN CENTER (10Mi)**

36 a.m.

42 a.m.

:24 a.m.

:42 a.m.

Wheelchair Men	9:3
Wheelchair Women	9:4
Pro Men	10
Pro Women	10

MBTA WEST NATICK, W. CENTRAL ST. MBTA NATICK, WALNUT STREET

#### **BEST PLACE TO WATCH**

With Fisk Pond as a backdrop, crowds gather on both sides of the road to cheer on participants before they hit Natick Center. Spectators pack Natick Common on Center Street, or take in beautiful views along Fisk Pond and Lake Cochituate.

**MOBILE APP TRACKING: 15K** 



Wheelchair Men Wheelchair Women Pro Men Pro Women

10:22 a.m. 10:35 a.m. 11:45 a.m. 12:10 p.m.



#### MBTA MULTIPLE LINES Hynes Convention Center MBTA Stop is not ADA accessible; please use Copley or Kenmore Green Line stop.

#### **BEST PLACE TO WATCH**

The final stretch on Boylston Street is what athletes have been training months for. Celebrate and cheer as they earn their unicorn medals!


MOBILE APP TRACKING: 35K, 40K, 25.2M, FINISH

WELLESLEY 11.72 Mi ----- 15.93 Mi

**ROAD CLOSURES** Approximately 7:30 a.m. to 3:35 p.m.

#### **TIMELINE THROUGH WELLESLEY SO. (HALF)**

Wheelchair Men Wheelchair Women Pro Men Pro Women



9:45 a.m.

9:52 a.m.

10:41 a.m.

10:58 a.m.

#### **BEST PLACE TO WATCH**

Just prior to the halfway point, Wellesley College is home to one of the loudest and most enthusiastic sports in all of road racing: The Wellesley Scream Tunnel.

**MOBILE APP TRACKING: 20K. HALF. 25K** 

NEWTON 15.93 Mi ----- 21.35 Mi

**ROAD CLOSURES** Approximately 7:00 a.m. to 4:45 p.m.

#### **TIMELINE AT BC (HEARTBREAK HILL)**

Wheelchair Men 10:07 a.m. Wheelchair Women Pro Men Pro Women

**BOSTON COLLEGE** 

#### **BEST PLACE TO WATCH**

The famed Newton Hills (Miles 17.5 - 21) challenge runners on their way to Boston, but feature very supportive and energetic fans on both sides of the road.

MOBILE APP TRACKING: 30K. 20M. 21M

Wheelchair Men 10:18 a.m. Wheelchair Women 10:29 a.m. Pro Men 11:30 a.m. Pro Women 11:57 a.m.

MBTA GREEN LINE. CLEVELAND CIRCLE: MULTIPLE STOPS OF C-LINE BRANCH

10:17 a.m. 11:16 a.m. 11:40 a.m.

MBTA GREEN LINE, WOODLAND:



RAC	$\mathbf{v} \mathbf{c}$	СНЕ	-
	$\sim$		-

START TIMES SUBJECT TO CHANGE

Wheelchair Men	9:06 a.m.
Wheelchair Women	9:09 a.m.
Pro Men	9:37 a.m.
Pro Women	9:47 a.m.
Para Athletics Division	9:50 a.m.
Wave 1	10:00 a.m.
Wave	10:25 a.m.
Wave 3	10:50 a.m.
Wave 4	11:15 a.m.

THE FINISH LINE WILL CLOSE AT 5:30 P.M.

#### **PLAN AHEAD: FAMILY MEETING AREA**

Prior to race day, make a plan for where to reunite with participants and loved ones. The Family Meeting Area is located on Stuart Street between Berkeley Street and Clarendon Street, and has alphabetical signs to support finding family. It takes considerable time to go from the finish to the Family Meeting Area, so please be patient when searching for runners!

#### ACCESSIBILITY

ADA-accessibile viewing is available near the Finish Line at the corners of Hereford and Boylston, Ring Road and Boylston, Fairfield and Boylston, and Exeter and Boylston. Please note: Hynes Convention Center MBTA is *not accessible*.

#### PARKING IN BOSTON

#### RACE WEEK

On-street parking in Boston's Back Bay is extremely limited during race week. The B.A.A.'s preferred parking garages are the Garage at 100 Clarendon and Prudential Center Garage.

RACE DAY Due to road closures and traffic congestion, spectators will not be able to park near the finish area.

#### PARKING

#### Garage at 100 Clarendon

- Prudential Center Parking (Huntington Avenue)
- Copley Place Parking (2 Copley Place)
- Boston Common Garage (Charles Street, closed race morning).

SPECTATOR GUIDELINES PLEASE READ BEFORE JOINING US ON THE COURSE

The **Boston Marathon** is a special celebration of running, community and accomplishments.

The B.A.A. is committed to creating an amazing race day experience for all. As a spectator of a B.A.A. event you play a powerful role in fostering a sense of belonging and community for participants, volunteers, staff, and fellow spectators. We are especially grateful to the cities and towns that host us year after year and appreciate the effort spectators make to treat every person, and their property, along the route with **dignity, respect**, and **care**.

Spectators are not allowed to enter the course, run alongside athletes, or impede athletes in any manner. Any person on the course without an official race bib or accreditation will be directed to leave the course immediately.

- Download the B.A.A. Racing App to track runners you want to spot on the course
- The MBTA is a good way to get around the course and is your best bet for seeing runners at multiple spots.
- Know your runner's start time and bib number.

Spectators are asked to be aware of their surroundings and to report suspicious conduct or items to the closest law enforcement officer or by calling 9-1-1.

Complete coverage of the Boston Marathon is available on WCVB-TV (Channel 5) and ESPN2. Tune in to see where leaders are on the course.



Presented by Tata Consultancy Services

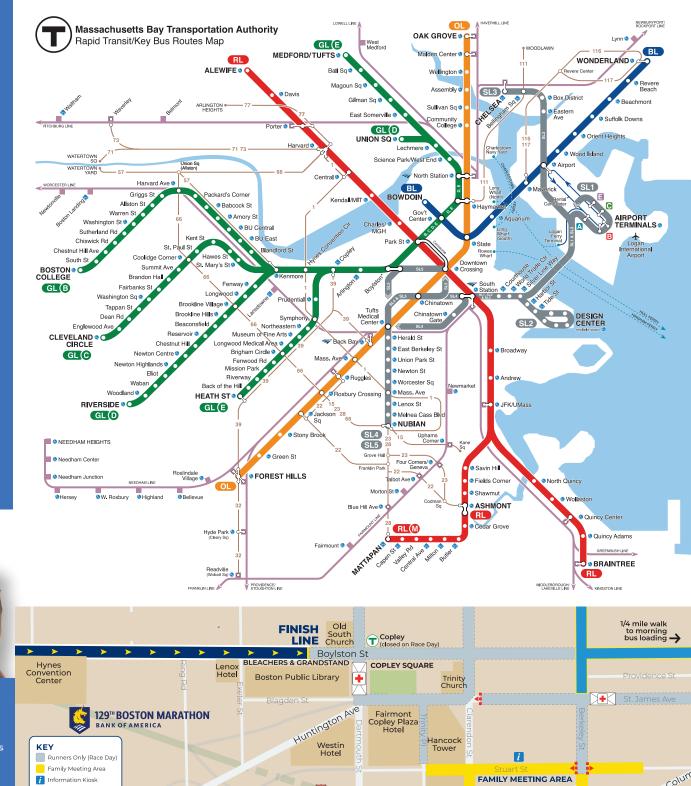
The free B.A.A. Racing App is your source for participant tracking, leader boards, results, race info, weather, course maps, photobooths, and more! Receive alerts as your favorite participants reach checkpoints on course. Download the B.A.A. Racing App today in your mobile app store.

#### VISIT FAN FEST IN CITY HALL PLAZA Presented by DICK'S Sporting Goods

City Hall Plaza will be full of fun activities, live music, sponsor activations, photo-ops, and more as part of Boston Marathon Fan Fest presented by DICK'S Sporting Goods.

Visit **baa.org** for hours and schedule of events.

•• Runner's Exits



Ρ

P